FI SEVIER

Contents lists available at ScienceDirect

Earth and Planetary Science Letters

journal homepage: www.elsevier.com/locate/epsl



Discussion

A comment on "Orogen-parallel, active left-slip faults in the eastern Himalaya: Implications for the growth mechanism of the Himalayan arc" by Li and Yin (Earth Planet Sci. Lett. 274 (2008) 258–267)

J. Van der Woerd ^{a,*}, Ph.-H. Leloup ^b, J. Liu-Zeng ^c, R. Lacassin ^d, P. Tapponnier ^d

- ^a Institut de physique du Globe de Strasbourg, UMR CNRS/UdS 7516, 5, rue Descartes 67084 Strasbourg, France
- ^b Laboratoire des Sciences de la Terre, CNRS UMR 5570, UCB Lyon1-ENS Lyon, Lyon, France
- ^c Institute of Tibetan Plateau Research, Chinese Academy of Sciences, Beijing, China
- ^d Institut de Physique du Globe de Paris, CNRS UMR 7154, Paris, France

ARTICLE INFO

Article history: Received 25 February 2009 Received in revised form 9 April 2009 Accepted 21 April 2009 Available online 28 May 2009

Editor: R.D. van der Hilst

1. Introduction

Understanding how convergence is partitioned in the Himalayan arc and across the entire Tibetan plateau provides critical kinematic constraints on mechanical models of continental lithospheric deformation. Based on geomorphic evidence, Li and Yin (2008) recently claimed to have discovered several active E–W trending left-lateral faults in south Tibet. These faults, interpreted to be part of a ~100 km-wide and >500 km-long Dinggye–Chigu fault zone (DCFZ), would follow the Himalayan arc from ~88°E to the eastern syntaxis (95°E). The total slip-rate across this zone would be at least 4 to 8 mm/yr, and possibly up to 25 to 70 mm/yr (when summing given slip-rate on each fault). The rates are then compared with the right-lateral slip-rate along the Karakorum fault in western Tibet, inferred to be between 1 and 10 mm/yr from the literature. It is concluded that, since 4 Ma, oroclinal bending is the dominant process in Himalayan tectonics (Klootwijk et al., 1985).

This article has major implications on the mechanics of the Himalayas and of the collision belts in general. Our fieldwork, geomorphic and geodetic analysis of the region studied by Li and Yin (2008) suggest that: 1) the geomorphic offsets interpreted by these authors are better explained by landform alignments with no

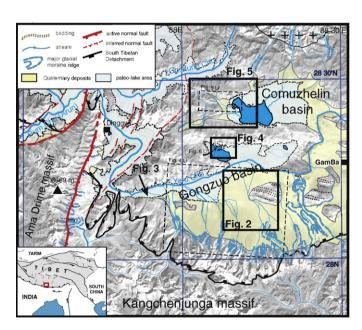


Fig. 1. Simplified geological and active fault map of the Dinggye region (see inset for location within Indo-Asia collision framework). The Gongzuo and Comuzhelin basins are characterized by folds, trending on average EW, of the Tethysian sediments in the hanging wall of the north dipping south Tibetan detachment system (e.g., Burg et al., 1984). Present-day active faults are NS trending normal faults (e.g. Armijo et al., 1986). Note the extension of high lake stands (at 4400 and 4460 m asl) marked by clear shorelines (sand bars, steep cliffs, etc...). Arrow is location of Fig. 3. Rectangles are Figs 2, 4 and 5.

^{*} Corresponding author.

E-mail address: jeromev@eost.u-strasbg.fr (J. Van der Woerd).

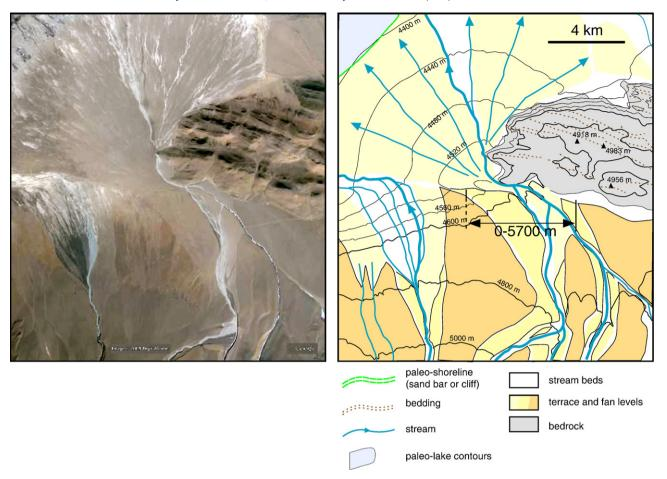


Fig. 2. Large river bed cannot be used to infer tectonic left-lateral displacement. River is deflected due to the bedrock outcrop partially damming the valley at the foot of the bajada (note ~E–W bedding in bedrock). Unconstrained bounds of the deflection range from 0 to 5.7 km.

tectonic origin, 2) GPS and earthquake data do not support E–W left-lateral shear in south Tibet and 3) there is no evidence for active left-lateral shearing so far in the region west of the eastern Himalayan syntaxis.

2. Active fault mapping and geomorphic offsets

A first and fundamental step in the study of Li and Yin (2008) is to map five previously unrecognized active faults. We suggest that



Fig. 3. Example of colluvial slope-deposits indurated by a calcareous matrix along the 4400 m asl paleo-lake shore line (see Fig. 1 for location). These are typical around the paleo-lake and have been mis-interpreted by Li and Yin (2008) as a scarp along an active fault trace. Arrow is location of inset.

some of the faults mapped by Li and Yin (2008) are paleo-shorelines or other geomorphic features with no tectonic origin. Several faults said to be active have no distinguishable trace on high-resolution images and do not show typical features of active strike-slip fault such as mole tracks or pull-apart depressions. The authors do not provide evidence other than the supposed deflected streams, deflected smooth terrace risers, or offset shorelines, but these deflections are not systematic and sometimes indicate opposite senses along a given fault. We will show that all geomorphic elements presented by the authors as evidence for active faulting are ambiguous and may be interpreted in a completely different way. Such demonstration can easily be performed using the Google Earth™ imagery and we briefly show some examples below.

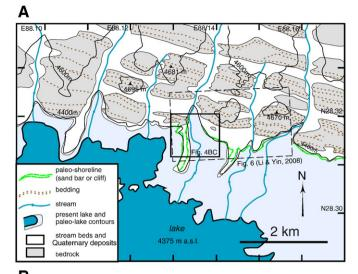
The South Gongzuo fault (CGF) is mapped as a range bounding structure, between the Gongzuo basin (~4500 m asl) and the high range of the Kangchengjunga foothills (~5100 m asl; Fig. 1). The fault is interpreted as left-lateral, offsetting streams by 500 to 3500 m (Fig. 4 in Li and Yin, 2008). In fact, the mapped fault exhibits a left-stepping geometry untypical of strike-slip faults and the range front is rather smooth and in the absence of slope break. Only 3 of the 11 stream channels crossing the fault are mapped as deflected by the fault and none of these offsets is clear (see for instance Li and Yin westernmost site where Fig. 4B of Li and Yin (2008) shows a marker - the valley edge - approximately aligned on either side of the supposed fault trace while they claim it is offset by 2.7 km). Furthermore, the fault is described as buried below the T2 fluvioglacial deposits in which the deflected channels are incised. This leads to an impossible relative timing with the fault at the same time older (because buried below the deposits) and younger (because offsetting the channels incised within the deposits) than the T2 deposits. We conclude that the southern boundary of the Gongzuo basin is better interpreted as a passive piedmont (bajada) with no evidence of active tectonics.

The Central Gongzuo fault (CGF) is interpreted to truncate several alluvial fans and to offset left-laterally one stream channel by ~1100 m (Fig. 4 in Li and Yin, 2008). This deflection, ranging from 0 m to 5.7 km when considering the whole width of the upstream channel, is most likely imposed by a large bedrock outcrop lying in front of the river course (Fig. 2). It cannot be used as a reliable geomorphic marker of tectonic offset. The western stretch of the CGF corresponds in the field to a scarp in colluvium indurated by a calcium carbonate matrix overlain by a thin sandstone level located at an elevation of 4400 m asl (Figs. 1 and 3). We rather interpret this deposit and the associated scarp as a paleoshoreline of a large paleo-lake that occupied a wide area of the upper Arun (or Pumqu) catchment (e.g., Wager, 1937; Armijo et al., 1986; see paleo-lake contour in Fig. 1).

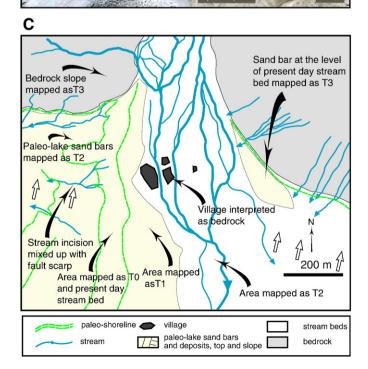
The North Gongzuo fault (NGF) is interpreted to have offset left-laterally three terrace levels by 85 to 380 m (Fig. 6 of Li and Yin, 2008). A closer examination of this area (Fig. 4) reveals that a large sand ridge was mistakenly interpreted as an active river channel, that mapped T1 terrace is in fact the slope of the sand ridge, that mapped T2 is the present-day stream bed, and that mapped T3 is a bedrock slope. No fault scarp (mixed up with little incisions) is visible, and no offset can be measured (Fig. 4).

The North Comuzhelin fault (NCF) is interpreted to lie on the southern flank of an E–W ridge extending into the Comuzhelin lake (Fig. 5) and to offset left-laterally paleo-shorelines by ~50 m (Fig. 5 of Li and Yin, 2008). A closer look to this area reveals that the

Fig. 4. A) Interpretation of the Northern Gongzuo basin region. B) High-resolution image of the site of terrace offsets described by Li and Yin (2008). C) High-resolution image interpretation showing the unreliable interpretation of Li and Yin (2008). No active fault is crossing the area, stream has barely formed any terrace. White arrows indicate inferred trace of active fault by Li and Yin (2008).







shorelines have been improperly mapped and exhibit an apparent right-lateral rather than left-lateral offset (Fig. 5C). In fact there is no clear evidence of any active fault in this area and the 15° east-dipping striations as indicated in Fig. 7A of Li and Yin (2008) suggest considerable amount of dip slip rather than an active strike-slip fault. The geomorphic evidence of dip slip is however lacking.

We conclude that Li and Yin (2008) do not provide any convincing morphological arguments to constrain the rate of active

left-lateral faults, neither the existence of such faults. The obtained Plio-Quaternary ages are thus useless to this respect.

3. Geophysical evidence

Using GPS data from two stations published by Paul et al. (2001), Li and Yin (2008) calculate a N–S shortening rate of 12 ± 3 mm/yr and an E–W left-slip rate of 2.5 ± 1.5 mm/yr between a station in south Tibet (#1) and a station on stable India (#2) (Fig. 6). This

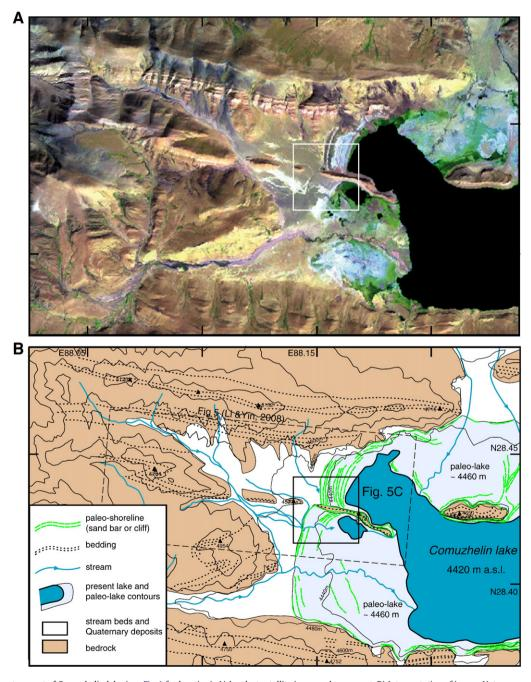


Fig. 5. Detail of the western part of Comuzhelin lake (see Fig. 1 for location). A) Landsat satellite image enhancement. B) Interpretation of image. Note uppermost shoreline (here a prominent sand bar) wrongly mapped by Li and Yin (2008) in their Fig. 5: the apparent horizontal separation is not left-lateral but right-lateral across the roughly EW elongated sedimentary bedrock outcrop itself interpreted as a strike-slip fault. Square is C. C) High-resolution image enhancement from GoogleEarth of upper paleo-lake shoreline on western shore of Comuzhelin lake (see location in Fig. 3). Arrows point to clear sand bars that show a right step across EW trending bedrock outcrop that cannot be interpreted as a left-lateral offset as suggested by Li and Yin (2008). No evidence of EW fault trace can be seen despite the high resolution of the image (pixel size of about 1 m).




Fig. 5 (continued).

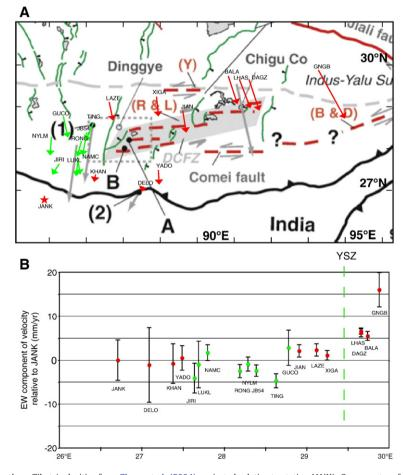


Fig. 6. A) plot of GPS velocities in southern Tibet (velocities from Zhang et al. (2004) projected relative to station JANK). Green vectors for stations west of Ama Drime massif. Background is Fig. 2 of Li and Yin (2008). B) Projection of EW component of velocities on a N–S profile (eastward values are positive). Velocities show no left-lateral component across the DCFZ. There may exist a strike-slip component, it is right lateral and significant only for stations located north of the suture zone (YSZ). The relative velocity between stations (JIAN, LAZE, XIGA) and stations (JANK,DELO,YADO, KHAN) amounts to about 2 mm/yr right-laterally (ignoring error bars). (For interpretation of the references to color in this figure legend, the reader is referred to the web version of this article.)

appears compatible with their lowest estimated slip rates. However, the authors recognize themselves that the two stations are not separated by the alleged DCFZ but by the Dinggye N–S normal fault and the Main Boundary Thrust (Fig. 6). Indeed, it would have been wiser to consider the Lhasa (LHAS) GPS station which is separated from station #2 by the DCFZ and the Main Boundary Thrust (see Fig. 2 of Li and Yin, 2008; Fig. 6). In that case the relative motion between the two stations would combine N–S shortening and E–W right-lateral shearing or E–W extension, which is incompatible with the proposed left-lateral faults. We show more GPS sites and velocities (Zhang et al., 2004) on Fig. 6, that show no evidence for left-lateral shear, and, which are more compatible with right-lateral shear, if any movement occurs across the DCFZ.

Focal mechanisms of two small earthquakes ($M\sim5$) (Priestly et al., 2007) indicate, respectively, no shear stress and right-lateral shear on E–W vertical planes. Li and Yin (2008) try to discuss how this could be compatible with E–W left-lateral shear. This exercise is useless as the ~70 km depth of the two events locate them in the Indian subducting slab (Priestley et al., 2007; De La torre et al., 2007; Liang et al., 2008). They have thus little to do with the state of stress in the south Tibetan crust. The upper crustal seismicity in south Tibet rather indicates almost pure N–S normal faulting with no sign of E–W left-lateral shear (e.g., Harvard GCMT; Liang et al., 2008).

4. Other evidence for left-lateral faulting in southeastern Tibet?

Citing Ratschbacher et al. (1992, 1994), Yin et al. (1994) and Li (1992), Li and Yin (2008) claim that evidence for E-W left-lateral faults extend to at least 92°E, defining the >500 km long DCFZ. It is also suggested that the fault zone could extend up to the eastern syntaxis where left-lateral faults were observed by Burg et al. (1998) and Ding et al. (2001) (Fig. 2 of Li and Yin, 2008). These assertions are rather surprising as most of these references are misquoted. The study by Ratschbacher et al. (1992) contains absolutely no data about evidence for left-lateral faulting. Ratschbacher et al. (1994) describe few left-lateral brittle faults near Xigaze, close to the Yarlung-Tsangpo suture zone, but these faults occur together with conjugate right-lateral ones and indicate a N8E compression not E-W left-lateral strike-slip faulting. From the right-stepping geometry of the N-S normal faults in the main rift systems (i.e. Yadong-Gulu) Ratschbacher et al. (1994) and Li (1992) proposed limited component of left-lateral shear in a ~N60° direction. This direction is oblique to that proposed for the DCFZ. Burg et al. (1998) and Ding et al. (2001) describe left-lateral faults (Yiema-La and Pai) limiting to the west the eastern Himalayan syntaxis (Namche-Barwa). However, these faults extend for ~150 km at most and strike almost N-S on the western side of the syntaxis, and bend to N50°E at their southern extremity. These faults certainly do not strike N70°E for ~225 km as dumped in Fig. 2 of Li and Yin (2008).

5. Conclusion

Geomorphology is a powerful tool to evidence and characterize active deformations (e.g., Tapponnier and Molnar, 1977; Armijo et al., 1986; Peltzer et al., 1988; Avouac et al., 1993; Gaudemer et al., 1995; Meyer et al., 1998; Van der Woerd et al., 2002). However, such analysis has to rest on careful observation of the landforms and not lead to the invention of active faults. Contrarily to what is stated by Li and Yin (2008) there is no evidence for E–W left-lateral faulting in

south Tibet east of Dinggye (88°E). The present-day stress field in that area corresponds to an E–W minor stress axis (σ 3) with ~N–S normal faults (e.g., Armijo et al., 1986). We conclude that there is no left-lateral DCFZ connecting south Tibet with the eastern syntaxis, which, symmetrically with the Karakorum fault, would play a major role in Himalayan arc oroclinal bending.

References

- Armijo, R., Tapponnier, P., Mercier, J.L., Tong Lin, Han, 1986. Quaternary extension in southern Tibet: field observations and tectonics implications. J. Geophys. Res. 91 (nB14), 13803–13872.
- Avouac, J.P., Tapponnier, P., Bai, M., You, H., Wang, G., 1993. Active thrusting and folding along the northern Tien Shan and late Cenozoic rotation of the Tarim relative to Dzungaria and Kazakhstan. J. Geophys. Res. 98B4, 6655–6804.
- Burg, J.P., Frunel, M., Gapais, D., Chen, G.M., Liu, G.H., 1984. Deformation of leucogranites of the crystalline Main Central Sheet in southern Tibet (China). J. Struct. Geol. 6, 535–542.
- Burg, J.P., Nievergelt, P., Oberli, F., Seward, D., Davy, P., Maurin, J.-C., Diao, Z., Meier, M., 1998. The Namche Barwa syntaxis: evidence for exhumation related to compressionnal crustal folding. J. Asian Earth Sci. 16 (2–3), 239–252.
- De la Torre, T.L., Monsalve, G., Sheehan, A.F., Sapkota, S., Wu, F., 2007. Earthquake processes of the Himalayan collision zone in eastern Nepal and the southern Tibetan plateau. Geophys. J. Int. 171, 718–738.
- Ding, L., Zhong, D.L., Yin, A., Kapp, P., Harrison, T.M., 2001. Cenozoic structural and metamorphic evolution of the eastern Himalayan syntaxis (Namche Barwa). Earth Planet. Sci. Lett. 192, 423–438.
- Gaudemer, Y., Tapponnier, P., Meyer, B., Peltzer, G., Guo, S., Chen, Z., Dai, H., Cifuentes, I., 1995. Partitioning of crustal slip between linked active faults in the eastern Qilian Shan, and evidence for a major seismic gap, the "Tianzhu gap", on the western Haiyuan fault, Gansu (China). Geophys. J. Int. 120, 599–645.
- Klootwijk, C.T., Conaghan, P.J., Powell, C.M., 1985. The Himalayan arc: large-scale continental subduction, oroclinal bending, and back-arc spreading. Earth Planet. Sci. Lett. 75, 316–319.
- Li, D., 1992. On tectonic asymmetrical evolution of the Himalayan orogenic belt. Earth Sci. 17 (5), 539–545 (in Chinese with English abstract).
- Li, D., Yin, A., 2008. Orogen-parallel, active left-slip faults in the eastern Himalaya: implications for the growth of the Himalayan arc. Earth Planet. Sci. Lett. 274, 258–267.
- Liang, X., Zhou, S., Chen, Y.C., Jin, G., Xiao, L., Liu, P., Fu, Y., Tang, Y., Lou, X., Ning, J., 2008. Earthquake distribution in southern Tibet and its tectonic implications. J. Geophys. Res. 113, B12409. doi:10.1029/2007JB005001.
- Meyer, B., Tapponnier, P., Bourjot, L., Métivier, F., Gaudemer, Y., Peltzer, G., Guo, S., Chen, Z., 1998. Mechanisms of active crustal thickening in Gansu–Qinghai, and oblique, strike-slip controlled, northeastward growth of the Tibet plateau. Geophys. J. Int. 135. 1–47.
- Paul, J., Bürgmann, R., Gaur, V.K., Bilham, R., Larson, K.M., Ananda, M.B., Jade, S., Mukal, M., Anupama, T.S., Satyal, G., Kumar, D., 2001. The motion and active deformation of India. Geophys. Res. Lett. 28 (4), 647–650.
- Peltzer, G., Tapponnier, P., Gaudemer, Y., Meyer, B., Guo, S., Yin, K., Chen, Z., Dai, H., 1988.
 Offsets of late quaternary morphology, rate of slip, and recurrence of large earthquakes on the Chang Ma fault (Gansu, China). J. Geophys. Res. 93 (B7), 7793–7812.
- on the Chang Ma fault (Gansu, China). J. Geophys. Res. 93 (B7), 7793–7812. Priestley, K., Jackson, J., McKenzie, D., 2007. Lithospheric structure and deep earthquakes beneath India, the Himalaya and southern Tibet. Geophys. J. Int. 172, 345–362.
- Ratschbacher, L., Frisch, W., Chen, C., Pan, G., 1992. Deformation and motion along the southern margin of the Lhasa block (Tibet) prior to and during the India-Asia collision. J. Geodyn. 16, 21–54.
- Ratschbacher, L., Frisch, W., Liu, G., Chen, C., 1994. Distributed deformation in southern and western Tibet during and after the India–Asia collision. J. Geophys. Res. 99, 19917–19945.
- Tapponnier, P., Molnar, P., 1977. Active faulting and tectonics in China. J. Geophys. Res. 82 (20), 2905–2930.
- Van der Woerd, J., Tapponnier, P., Ryerson, F.J., Mériaux, A.-S., Meyer, B., Gaudemer, Y., Finkel, R.C., Caffee, M.W., Zhao, G., Xu, Z., 2002. Uniform Post-Glacial slip-rate along the central 600 km of the Kunlun Fault (Tibet), from ²⁶Al, ¹⁰Be and ¹⁴C dating of riser offsets, and climatic origin of the regional morphology. Geophys. J. Int. 148, 356–388.
- Wager, L.R., 1937. The Arun River drainage pattern and the rise of the Himalaya. Geogr. J. 89 (3), 239–250.
- Yin, A., Harrison, T.M., Ryerson, F.J., Chen, W., Kidd, W.S.F., Copeland, P., 1994. Tertiary structural evolution of the Gangdese thrust system, southeastern Tibet. J. Geophys. Res. 99. 18175–18201.
- Zhang, P., Shen, Z., Wang, M., Gan, W., Bürgmann, R., Molnar, P., Wang, Q., Niu, Z., Sun, J., Wu, J., Sun, H., You, X., 2004. Continuous deformation of the Tibetan Plateau from Global Positioning System data. Geology 32, 809–812.

FISEVIER

Contents lists available at ScienceDirect

Earth and Planetary Science Letters

journal homepage: www.elsevier.com/locate/epsl



Discussion

Reply to "A comment on "Orogen-parallel, active left-slip faults in the Eastern Himalaya: Implications for the growth mechanism of the Himalayan Arc" by Li and Yin (Earth Planet Sci. Lett. 274 (2008) 258–267)" by Van der Woerd et al.

Dewei Li^a, An Yin^{b,c,*}

- ^a Faculty of Earth Sciences and Center for Tibetan Plateau Studies, China University of Geosciences (Wuhan), 430074 Wuhan, Hubei Province, China
- b Department of Earth and Space Sciences and Institute of Geophysics and Planetary Physics, University of California, Los Angeles, CA 90095-1567, USA
- ^c Structural Geology Group, China University of Geosciences (Beijing), Beijing, China

We thank Van der Woerd et al.'s comment on our recent work that documents the existence of active easter-trending left-slip faults in the eastern Himalaya. In the comment, they raised the possibility that the left-slip faults may represent geomorphologic features unrelated to active tectonics. Although our study is preliminary and many details remain to be worked out by careful and systematic investigations in the future, we believe that the first-order interpretation of a diffuse left-slip fault zone in the eastern Himalayan arc is correct. In addition to the evidence we presented in our paper, we want to emphasize the following points. (1) The active faults we documented can be observed directly in the field in a few places. (2) The systematic eastward curving of the south-flowing stream across the Central Gongzuo fault would have flowed up-stream relative to the regional west-flowing Kuqu Zangpo if it were a pure geomorphic feature as

suggested by Van der Woerd et al. This odd drainage geometry is best explained by left-lateral offset along the active Central Gongzuo fault. (3) The GPS data cited by Van der Woerd et al. do no refute active left-slip faulting across the Dinggye–Chigu Co fault zone. The reference framework used in their Fig. 6 is misleading, which is located south of the active Main Frontal Thrust that adds additional and unrelated complexity to the problem discussed in our study. Using station JAIN located north of the fault zone as a reference point, the average values of all three GPS stations located directly south of the fault zone (i.e., at KHAN, DELO and YADO) show left-slip motion with a slip rate of 4–7 mm/yr. This rate is consistent with our estimated long-term slip rate across the left-slip fault zone.

^{*} Corresponding author. Department of Earth and Space Sciences and Institute of Geophysics and Planetary Physics, University of California, Los Angeles, CA 90095-1567, USA. *E-mail address*: yin@ess.ucla.edu (A. Yin).